

2018 TRANSPORTATION IMPROVEMENT PROGRAM

Adopted October 11, 2017

Information provided in this Transportation Improvement Program (TIP) is gathered from member jurisdictions and will be used to represent the region's projects in the Statewide Transportation Improvement Program (STIP). It includes both MPO and non-MPO transportation projects for the Whatcom County region and annual certifications required by federal law.

Prepared by the Whatcom Council of Governments using funds contributed by member jurisdictions and grants from the Washington State Department of Transportation, the U.S. Department of Transportation Federal Highways and the Federal Transit Administration.



TABLE OF CONTENTS

2017 Membership of the Whatcom Council of Governments	Page iii
Executive Committee	
Council Board	
Whatcom Transportation Policy Board	
WTPB Resolution #2017-10-1	v
Metropolitan Planning Organization Boundary map	vii
Regional Transportation Planning Organization Boundary map	
Introduction	Page 1
Background	1
Metropolitan Planning Area and Description	1
Regional Transportation Planning Organization	1
Purpose and Scope of the Transportation Improvement Program	2
TIP Legislative Requirements	2
TIP Development Process	3
MPO and RTPO Roles in TIP Development	3
Initial TIP Development	3
Public Involvement	4
Additional Information	5
Intermodal/Multimodal Approach	5
TIP Amendment Process	
Congestion Management	7
Air Quality	
Metropolitan Transportation Planning Process - Self Certification	9
Consistency with the Whatcom Transportation Plan	10
Financial Plan	10
Funding Programs	10
FTA Section 5307 Urban Areas	10
Bridge Replacement and Rehabilitation Program (BR)	10
Coordinated Border Infrastructure (CBI)	10
Ferry Boat Program (FBP)	11
Demonstration (DEMO)	11
Interstate System (IM)	
National Highway Performance Program (NHPP)	
Surface Transportation Block Grant (STBG)	
Transportation Alternatives Program (TA)	
Project and Financial Tables	12

Federal Funding Program Abbreviations	12
State Funding Program Abbreviations	
2016 TIP Projects not included in 2017 TIP	14
Secured Funding Sources Chart	15
Project Lists	
4-Year Funding Secured Metropolitan projects	17
4-Year Funding Secured Regional non-MPO projects	201
Financial Feasibility Table	213
6-Year Unfunded Metropolitan and Regional non-MPO Projects	23

2017 Whatcom Council of Governments Membership

Executive Committee

Bellingham City Council Mayor of Sumas
Mayor of Bellingham Port of Bellingham
Mayor of Blaine Whatcom County Council
Mayor of Ferndale Whatcom County Executive

Council Board (Executive Committee plus)

Bellingham City Council
Birch Bay Water and Sewer District
Lake Whatcom Water & Sewer District
Sudden Valley Community Association
Lummi Indian Business Council Chair
Western Washington University
Mayor of Everson
Whatcom County Council
Mayor of Lynden
Whatcom Transportation Authority

WTPB Policy Board (Executive Committee plus)

Bellingham Technical College Whatcom Community College CTAG Representative Whatcom Transportation Authority Mayor of Everson WSDOT Mt. Baker Area Mayor of Lynden 40th District Senator 40th District Representative Nooksack City Council 40th District Representative Nooksack Indian Tribal Council 42nd District Senator Northwest Economic Council 42nd District Representative TTAG Representative 42nd District Representative Western Washington University

WCOG 2018 TIP iii

Blank Page

IN THE MATIER OF ADOPTION OF THE 2018 WHATCOM COUNCIL OF GOVERNMENTS) TRANSPORTATION IMPROVEMENT PROGRAM) Resolution #2017-10-1

WHEREAS, the Whatcom Council of Governments' Whatcom Transposition Policy Board, hereinafter referred to as the POLICY BOARD, is the Metropolitan Planning Organization (MPO) for the Bellingham-Ferndale and unincorporated Whatcom County urbanized area; and

WHEREAS, the POLICY BOARD, is the Regional Transposition Planning Organization (RTPO) for Whatcom County; and

Whereas, the POLICY BOARD as the MPO and the RTPO has the responsibility of annually developing, adopting, and amending a Transportation Improvement Program (TIP); and

WHEREAS, transpoliation improvement projects must be included in the TIP to be eligible for federal assistance under Federal Highway Administration and Federal Transit Administration funding programs; and

WHEREAS, the POLICY BOARD celiifies that all requirements of 23 U.S.C. Section 134 Transportation Planning are met; and

WHEREAS, the POLICY BOARD celtifies that the TIP meets all Federal and State air quality requirements; and

NOW THEREFORE BE IT RESOLVED BY THE WHATCOM TRANSPORTATION POLICY BOARD:

Approves the scope and content of the 2018 Transportation Improvement Program, with the understanding that minor changes may be required after federal review, for submission to the Washington State Depriment of Transpoliation, Federal Highway Administration and Federal Transit Administration.

ADOPTED: 10/11/2017

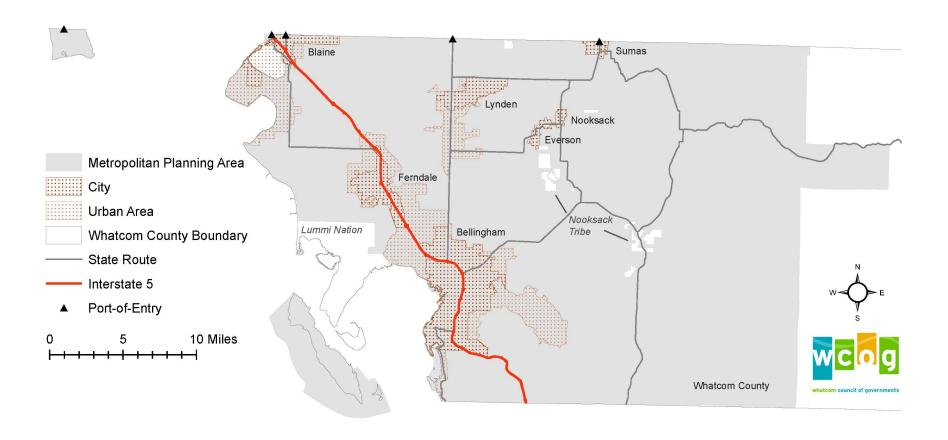
Michael McAxlev

Executive Director Robert H. Wilson, AICP

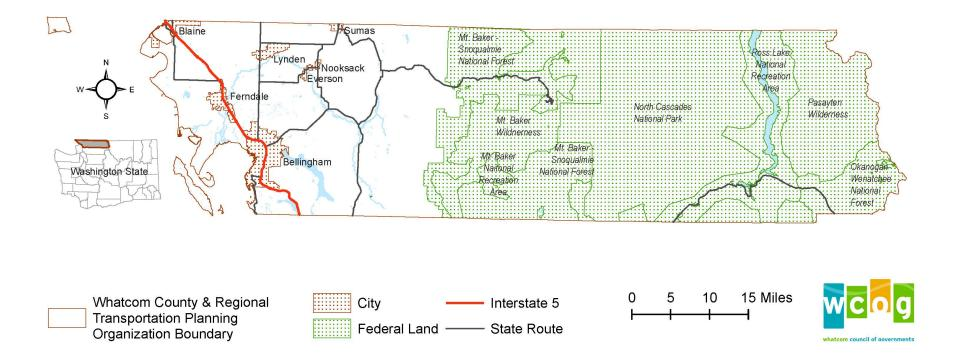
Blank Page

Whatcom Metropolitan Planning Area

The following map shows the Whatcom Metropolitan Planning Area boundary as approved by agreement between the WCOG and the Washington State Governor in 2013. The Lummi Nation and Nooksack Indian Tribe chose not to include their lands.



Whatcom Regional Transportation Planning Organization (RTPO) Boundary



INTRODUCTION

Background

The Whatcom Council of Governments (WCOG) was established in 1966 as a 16-member intergovernmental agency. Members of the WCOG represent the general-purpose local and special district governments in Whatcom County. The existing WCOG structure was formed under R.C.W. 36.70.060, which authorized creation of regional planning councils.

The principal mission of the WCOG is to provide a forum for the exchange of information and data on a regional basis. To accomplish this mission, WCOG provides local jurisdictions with technical support and coordination in transportation, and census data information services.

The TIP document was prepared as part of the SFY 2018 & 2019 Unified Planning Work Program.

Metropolitan Planning Area and Description

Following the 1980 Census, the City of Bellingham and the surrounding metropolitan area was designated as an "urbanized area," with a population over 50,000. In 1981, WCOG was designated as the area's Metropolitan Planning Organization (MPO). This designation makes additional federal transportation funds available for transit and road improvements and transportation planning.

In 1993, WCOG revised the Whatcom County Metropolitan Planning Area boundaries to reflect the requirements of the Intermodal Surface Transportation Efficiency Act. The metropolitan planning area includes the cities of Bellingham and Ferndale, the unincorporated area of Whatcom County known as Sudden Valley, and portions of the unincorporated county north of Bellingham and Ferndale (Figure 1). WCOG is annually recertified as the Whatcom County MPO.

In 2013, the Whatcom Transportation Policy Board, with concurrence from the Governor, expanded the Metropolitan Planning Area boundary to encompass the populated areas of Whatcom County with a couple exceptions. The Lummi Nation reservation, the Nooksack Tribe trust lands and the portion of State Highway 20 east of Mount Baker are excluded from the boundary.

Regional Transportation Planning Organization

On September 20, 1990 the WCOG was designated by the governor as the Regional Transportation Planning Organization (RTPO) for Whatcom County. In 1990-1991, the RTPO Policy Board was established from the membership of the WCOG Council Board. Each member jurisdiction in the WCOG agreed to the RTPO acting as the designated project selection body for Regional Surface Transportation Program funds and Transportation Alternative Program funds. The region encompasses all of Whatcom County (Figure 2).

Purpose and Scope of the Transportation Improvement Program

WCOG is required by Federal and State regulations to develop a **Transportation Improvement Program** (**TIP**); it must be updated every two years, or more frequently. The TIP is the financial plan that identifies and prioritizes federally funded transportation projects to be carried out in the Whatcom County Metropolitan Planning Area. Projects including Federal funds must appear in the WCOG TIP. Projects in the WCOG TIP are approved by the WCOG Whatcom Transportation Policy Board, Governor, Federal Highway Administration (FHWA), and Federal Transit Administration (FTA). The projects are then included in the Statewide TIP (STIP). **While the TIP** is a six-year document, the primary focus is on the first four years: 2018 - 2021. All projects in this TIP are consistent with the Whatcom Mobility 2040 adopted June 14, 2017.

WCOG's annual TIP aids in the coordination and cooperation of transportation planning in the region. The TIP also provides the public, elected officials, state and local staffs, transit providers, and other interested parties the opportunity to review regional projects for consistency with regional goals and policies.

TIP Legislative Requirements

The Whatcom Council of Governments' TIP has been developed in response to two pieces of legislation:

- 1. Public Law 114-357 Fixing America's Surface Transportation Act (FAST Act)
- 2. Revised Code of Washington, Title 47, Chapter 47.80.

FAST Act and requires Metropolitan Planning Organizations to prepare a TIP detailing those projects within the Metropolitan Area Boundary that are regionally significant or to be completed with federal transportation funds. The Washington State RTPO law requires Regional Transportation Planning Organizations to prepare a TIP in cooperation with Washington State Department of Transportation (WSDOT) detailing all projects in Whatcom County that are regionally significant or to be completed with federal transportation funds. WSDOT coordinates the Statewide TIP development with WCOG to ensure consistency with regional goals. Metropolitan projects are listed separately from non-Metropolitan, or rural, projects (those outside the adopted Metropolitan area boundary).

The FAST Act focuses on the first four years of the six-year project lists and requires fiscal constraint (projects prioritized in the first four years of the TIP are required to show reasonably available funding sources). Projects in the TIP are prioritized on an annual basis as the following:

- 1. 2018 projects are priority one.
- 2. 2019 projects are priority two.
- 3. 2020 projects are priority three.
- 4. 2021 projects are priority four.

The planned but not funding secured projects are shown in the unfunded section of this TIP.

The MPO section lists the metropolitan projects, the non-MPO section lists the projects outside the Metropolitan Planning Area (MPA) boundary, and the UNFUNDED section lists the countywide, planned, regionally significant projects that do not have secure funding.

TIP DEVELOPMENT PROCESS

MPO and RTPO Roles in TIP Development

The metropolitan planning requirements of FAST Act have enhanced the role of the MPO in developing the TIP. WCOG uses a continuous and comprehensive planning process in cooperation with WSDOT and member jurisdictions in the development of the combined Regional and Metropolitan Transportation Plan (MTP) and the combined Regional and Metropolitan TIP. The TIP must be consistent with the Whatcom Transportation Plan. The FAST Act requires the plan to consider land use and alternative transportation modes and their system connectivity. As the MPO, and in cooperation with local jurisdictions, WCOG will prioritize proposed federally funded projects according to their significance and consistency with Whatcom Transportation Plan.

Under the Growth Management Act (GMA), the transportation planning goal requires the encouragement of "efficient multimodal transportation systems that are based on <u>regional priorities</u> and coordinated with county and city comprehensive plans." WCOG assumed the RTPO role to achieve regional objectives. RTPOs are required to certify that the transportation chapters of jurisdiction's GMA comprehensive plans are consistent with regional transportation plan. Transportation Improvement Plans are also required to be consistent with the regional transportation plan.

Initial TIP Development

Whatcom Council of Governments initiates the development of the TIP in July of each year when local jurisdictions and agencies provide copies of their own TIPs to WCOG. The Washington State Department of Transportation and the Whatcom Transportation Authority also submit their TIPs to WCOG as a source of projects for inclusion in the WCOG TIP.

The TIP submissions are compiled into a comprehensive document for the metropolitan and non-MPO areas of Whatcom County. Review and refinement occurs continuously throughout the process to arrive at a program of improvements that is both consistent with the regional transportation plan and financially feasible. Stages of the development process include:

- 1. Preparation and submission to WSDOT of local six-year programs.
- 2. Submission of six-year road programs to MPO/RTPO (WCOG).
- 3. Project review and prioritization by WCOG ensuring that:
 - a. All projects scheduled for federal funding are included in the TIP.
 - b. All projects are fiscally constrained by showing a four-year implementation schedule and funding source by program.

- c. The TIP was developed in cooperation with the State.
- d. The public and interested parties were afforded an opportunity to comment on the TIP in accordance with the WCOG Public Participation Policy.
- e. The TIP is consistent with the Whatcom Mobility 2040 adopted June 14, 2017.
- f. The TIP provides for the development of an intermodal transportation system that considers all modes of transportation.
- g. TIP projects are consistent with Title VI of the Civil Rights Act.
- h. The TIP includes FTA Title VI Assurances.
- 4. WCOG will adopt and submit the regional TIP to WSDOT by November 1st.
- 5. Final review of the WCOG TIP will be completed by WSDOT with final project selection incorporated into the STIP for the Washington State Governor's approval.
- 6. The STIP is submitted to the Federal Highway Administration (FHWA) and the Federal Transit Administration (FTA).
- 7. After the STIP is approved by the Federal Highway Administration and Federal Transit Administration, the local jurisdiction or agency may proceed with project funding obligation through local agency agreements with WSDOT.

Public Involvement

1. WCOG has adopted a public participation policy including a requirement for a public notice and availability of draft documents fourteen days in advance of a public hearing or meeting where documents will be reviewed or approved. A public notice was published in the local paper of record fourteen days before the combined MPO/RTPO public hearing on October 11, 2017, where this TIP was reviewed. The notice was published in the Bellingham Herald on September 24, 2017. A copy of the public notice is available at the WCOG.

In addition to WCOG public participation process, local jurisdictions and agencies submitting projects for the WCOG TIP conduct their own public participation opportunities when they adopt TIPs during their respective council meetings.

2. Significant comments:

WCOG certifies that citizens and interested parties have been provided early and reasonable opportunity to comment on the proposed TIP as required under MAP-21 Section 5303 (j)(1), and WCOG's <u>Public Participation Policy</u>. The WCOG TIP was adopted at a meeting of the WCOG Whatcom Transportation Policy Board (RTPO & MPO) on October 11, 2017. A public notice was published on September 24, 2017 in the Bellingham Herald, advertising availability of the draft WCOG TIP. The projects have also undergone a local public process at the jurisdiction level.

Additional Information

The WCOG TIP covers six years from 2018 through 2023. The first four years of the TIP are fiscally constrained. The TIP project tables show only the first four years of the projects.

All federally funded projects in the MPA boundary and in the RTPO region have been included in the TIP. Federal funding for the projects does not exceed the amounts reasonably anticipated to be available to each jurisdiction.

The TIP was developed in cooperation with the local jurisdictions and agencies and WSDOT.

Intermodal/Multimodal Approach

Projects listed in the 2018 TIP provide consideration for alternative transportation modes to the extent possible. Projects may include bicycle, pedestrian and ferry projects in the region that addresses multimodal needs. WTA provides fixed route and paratransit bus service in Whatcom County.

TIP Amendment Process

Federal requirements stipulate that changes to the TIP require an amendment to the original document, which then triggers an amendment to the STIP. This is important because a jurisdiction cannot proceed with a project for which it has been awarded federal money until the STIP is formally amended and approved by the federal agencies, even though the jurisdiction has been awarded money for the project. Most local agencies are anxious to proceed with these projects as soon as possible after selection for funding. That is why the TIP and STIP amendment procedures need to be efficient.

Depending upon the kind of change required of the TIP, this amendment may be a "formal amendment" process or a streamlined "administrative modification." A third class of project changes do not require the STIP to be changed. WCOG's amendment and correction processes for the TIP incorporate guidance provided by WSDOT on amending and correcting the STIP.

1. Formal Amendment

A formal amendment is triggered by one of the following conditions:

- Adding a New Project
- Deleting a Project
- Changes to a project's total programmed amount* greater than 30% (or any amount greater than \$3 million). This includes adding or subtracting funds from currently programmed phases. * Total programmed amount = A project's current 4-year STIP total of programmed funds
- Major Scope Changes

- Adding a future phase of a project
- Adding Federal dollars to a project currently in the TIP/STIP that does not have federal funds (federalizing a project).

The formal amendment process takes three to four months to complete. Following are steps of the amendment process.

- Submittal of an TIP amendment request from the local agency or WSDOT to WCOG;
- Public notice and comment opportunity for the proposed TIP amendment;
- Review of the proposed amendment by the Whatcom Transportation Policy Board and adoption of a resolution amending the current TIP;
- Submittal of the TIP amendment and reports to WSDOT with a request to amend the STIP to reflect the recently amended TIP;
- Review of the requested STIP amendment by WSDOT and "batching" of the request with those from other regions into one monthly STIP amendment request;
- Submittal to FHWA and/or FTA of the proposed STIP amendment;
- Review of the proposed STIP amendment by FHWA and/or FTA, and approval;
- Authorization by the federal agencies for the local jurisdiction to proceed with spending the money awarded to its project.

2. Administrative Modification

The second type of process, the administrative modification, is reserved for those projects that have already been reviewed and approved by the WTPB for inclusion in the TIP. An administrative modification is used in one of the following conditions:

- Revisions to lead agency
- Adding a prior phase of a project not previously authorized
- Changes to a project's total programmed amount* less than 30% (or any amount less than \$3 million). This includes adding or subtracting funds from currently programmed phases. Note: In order to reprogram funds decreased from a project or phase (i.e. adjust to award), the STIP will need to be updated prior to or at the same time funds are being reprogrammed.
 - * Total programmed amount equals a project's current 4-year STIP total of programmed funds.
- Minor changes or errors in project information such as: environmental type, right of way required, improvement type, project limits, functional classification, typographical errors, transposed numbers, etc.

In these cases, the projects were selected, reviewed, and approved through the local TIP development process. Planned projects are also reviewed during the TIP development process.

The administrative process is still triggered by a request from a local agency or WSDOT to WCOG. However, the amendment moves directly from WCOG staff to WSDOT staff, with time of approval reduced to under two months.

The administrative modification process reflects the efforts of state and regional agencies to develop a more streamlined process that better serves the needs of local communities while maintaining the integrity of the TIP development process. Administrative modifications are available for review on the WCOG website.

3. Updates Not Requiring STIP Change

The following do not require the STIP to be changed, as they will be reflected in the annual obligation report or subsequent STIP as applicable:

- Moving a project within the four years of the STIP.
- Changes in a project's federal fund source(s)
 (Any change from IM to NHS or STP etc., is an update only as this is a funds management action)
- Any and/or all federal funds currently programmed in the STIP for a particular project without consideration of the phase split.
 - o For example: Programmed amounts are:
 - PE 1,000,000
 - CN 4.000.000
 - Authorization for PE of 1,750,000 is allowed without a change to the STIP since the funds are programmed, or
 - Authorization for CN of 5,000,000 if the funds were not utilized for PE.
- All adjustments in a project's funding authorization for award of a contract.

To initiate a technical correction, the local agency or WSDOT will contact WCOG staff with the request. WCOG staff will verify the change does not require STIP action and then make the requested change to the TIP. Depending on the timing of the request, the process typically takes a week to complete.

Congestion Management

WCOG is not a Transportation Management Area (TMA) that serves an urbanized area greater than 200,000. TMA provisions of FAST Act planning requirements are not applicable to the WCOG MPO or RTPO.

Air Quality

WCOG is not an air quality non-attainment area. Air quality requirements of FAST Act are not applicable to WCOG 2018 TIP.

Blank Page

METROPOLITAN PLANNING ORGANIZATION SELF-CERTIFICATION FOR THE FOLLOWING METROPOLITAN PLANNING AREA

In accordance with 23 CFR Part 450, §450.336, the Washington State Department of Transportation (WSDOT) and the whatcom Council of Government Metropolitan Planning Organization (MPO) for the whatcom County Metropolitan Planning Area (MPA), hereby certify that the metropolitan transportation planning process is being carried out in accordance with all applicable requirements including:

- 1. 23 U.S.C. 134, 49 U.S.C. 5303, and this subpart;
- 2. In nonattainment and maintenance areas, sections 174 and 176 (c) and (d) of the Clean Air Act, as amended (42 U.S.C. 7504, 7506 (c) and (d)) and 40 CFR part 93;
- 3. Title VI of the Civil Rights Act of 1964, as amended (42 U.S.C. 2000d-1) and 49 CFR part 21;
- 4. 49 U.S.C. 5332, prohibiting discrimination on the basis of race, color, creed, national origin, sex, or age in employment or business opportunity;
- 5. Section 1101(b) of the FAST Act (Pub. L. 114-357) and 49 CFR part 26 regarding the involvement of disadvantaged business enterprises in DOT funded projects;
- 6. 23 CFR Part 230, regarding the implementation of an equal employment opportunity program on Federal and Federal-aid highway construction contracts;
- 7. The provisions of the Americans with Disabilities Act of 1990 (42 U.S.C. 12101 et seq.) and 49 CFR parts 27, 37, 38, and 28 CFR Part 35;
- 8. The Older Americans Act, as amended (42 U.S.C. 6101), prohibiting discrimination on the basis of age in programs or activities receiving Federal financial assistance;
- 9. Section 324 of title 23 U.S.C. regarding the prohibition of discrimination based on gender; and
- 10. Section 504 of the Rehabilitation Act of 1973 (29 U.S.C. 794) and 49 CFR part 27 regarding discrimination against individuals with disabilities.
- 11. Uniform Administrative Requirements, Cost Principles, and Audit Requirements for Federal Awards (2 CFR part 200).

WSDOT
Ciff That
Signature
Clofford L. Hall
Printed Name
TRANSS. Flower
Title
10/17/17 Date

CONSISTENCY WITH WHATCOM TRANSPORTATION PLAN

The projects contained in the 2018-2023 years of the TIP are consistent with the goals of Whatcom Mobility 2040. WCOG prepares the TIP based on input from local agencies and WSDOT, and all projects are considered for their consistency with Whatcom Mobility 2040.

FINANCIAL PLAN

This TIP is based on, and therefore consistent with, the region's Whatcom Transportation Plan (WTP) required under Title 23 CFR Part 450. Financial feasibility for the region is well-stated in that plan. Any questions regarding feasibility of any TIP project may be answered by referring to the WTP. The project expenditures are listed in year of expenditure amounts as determined by the individual agencies. A regional approach to determining year of expenditure amounts will be implemented when Federal Highway Administration and the Federal Transit Administration issue guidance on the matter.

FEDERAL FUNDING PROGRAMS

FTA Section 5307 Urban Areas

FTA Section 5307 provides transit operators with predictable funding. Grants are allocated on a per capita basis to large urbanized areas. In small urban areas, the funding is distributed on a per capita basis, but the actual "schedule for release" is negotiated between WSDOT and the small transit operators. Section 5307 funds may be used for capital acquisition.

Bridge Replacement and Rehabilitation Program

The Bridge Replacement and Rehabilitation Program is used to fund improvements to bridges determined to be deficient because of structural problems, physical deterioration, or functional obsolescence. The program assists local governments replace or rehabilitate roadway bridges over waterways, topographical barriers, other roadways, railroads, canals, ferry landings, etc. Funding of projects in this program is on a competitive basis. All jurisdictions must inventory their bridges according to state procedures. A statewide priority listing is established based in the inventory. Bridge projects are evaluated and selected on a priority basis by a committee comprised of city, county and WSDOT representatives.

Coordinated Border Infrastructure

The CBI funding is used to improve the safe movement of motor vehicles at or across the land border between the U.S. and Canada and the land border between the U.S. and Mexico.

Ferry Boat Program or Ferry Boat Discretionary (FBP)

The Ferry Boat Program Program provides a special funding category for the construction of ferry boats and ferry terminal facilities.

Highway Safety Improvement Program (HSIP)

The overall purpose of the Highway Safety Improvement Program is to achieve a significant reduction in traffic fatalities and serious injuries on all public roads through the implementation of infrastructure-related highway safety improvements.

Interstate System (IM)

The Interstate System, although part of the National Highway System (NHS), continues to receive separate categorical funding. There are three distinct categories of interstate funding: Interstate Construction, Interstate Substitute Highway projects and Interstate Maintenance. Funding for Interstate Construction and Interstate Substitute Highway projects are based on a cost estimate to complete the interstate system. Funding factors for Interstate Maintenance (formerly the Interstate Resurfacing, Restoration, Rehabilitation and Reconstruction Program) include lane miles and vehicle miles traveled.

National Highway Performance Program (NHPP)

MAP-21 created the NHPP as a new category for federal transportation funding that incorporates Interstate Maintenance, the National Highway System (NHS) and the Highway Bridge Program for bridges that are on the NHS.

Surface Transportation Block Grant (STBG) – formerly Surface Transportation Program (STP)

The FAST Act STBG replaces the SAFETEA-LU's STP grant program that is used on any road (including NHS routes) that is not classified as a local or minor rural collector on the Federal-Aid highway system. Note that projects programed in the TIP and STIP still use the STP acronym. Bridge projects on any public road and transit capital projects are eligible to utilize STP funds.

Transportation Alternatives (TA)

Created by MAP-21, TA program (set-aside of Surface Transportation Block Grant program) funds transportation alternatives programs and projects including federally funded pedestrian and bicycle facilities, infrastructure projects for improving non-driver access to public transportation and improved mobility, community improvement activities, and environmental remediation; recreational trail projects; and safe routes to school projects.

TIP PROJECT AND FINANCIAL TABLES

The project and financial tables of the 2018 TIP are arranged in three tabs, MPO, non-MPO and Unfunded.

The **MPO** section includes the funding secured four-year Metropolitan projects with a Financial Feasibility reports.

The **non-MPO** section includes the funding secured four-year non-MPO projects (outside the MPO boundary).

The **Unfunded** section includes the planned but not funding secured six-year MPO and non-MPO projects. The following abbreviations are used throughout the project tables:

Federal Funding Program Abbreviations

BIA Bureau of Indian Affairs

BR Bridge Replacement or Rehabilitation
CBI Coordinated Border Infrastructure
CDBG Community Block Development Grant
CMAO Congestion Mitigation Air Quality

DEMO SAFETEA-LU Demonstration or High Priority Projects

Discretionary Public Highway Lands, Scenic Byways, Other

FBP Ferry Boat Program

HSIP Highway Safety Improvement Program

IC Interstate Construction IM Interstate Maintenance

IRR & TTP Indian Reservation Roads & Tribal Transportation Program

NHS National Highway System

NHPP National Highway Performance Program

SRTS Safe Routes To Schools

STP Surface Transportation Program (WSDOT only)

STP(C) STP Statewide Competitive Program

STP(L) STP Legislative Earmarks STP(R) STP Rural Regionally Selected

STP(S) STP Safety including hazard elimination and railroad crossing improvements

STP(US) STP Urban Small TAP(US) TAP Urban Small

TAP(SR) TAP Safe Routes to School

3037 Federal Transit Administration - JobAccess/Reverse Commute

Federal Transit Administration - Urban Areas

5309(Bus) Federal Transit Administration - Bus

5309(NS) Federal Transit Administration - New Starts

5310 Federal Transit Administration - Elderly/Disabled Persons

5311 Federal Transit Administration - Rural Areas

State Funding Program Abbreviations

AIP Urban Arterial Program (formerly Arterial Improvement program)

CAPP County Arterial Preservation Program

CHAA Route Transfer Program (formerly City Hardship Assistance Program)

CRAB County Road Administration Board

CWA Connecting Washington

FMSIB Freight Mobility Strategic Investment Board PSMP Pedestrian Safety & Mobility Program

PWTF Public Works Trust Fund RAP Rural Arterial Program

SCP Small City Arterial Program (formerly Small City Program)

TIB Transportation Improvement Board
TPP Transportation Partnerships Program

WSDOT WSDOT funding

OTHER Any other state fund codes

The following graphs depict the variety of federal funding sources for the funding secured projects of both the MPO and non-MPO sections.

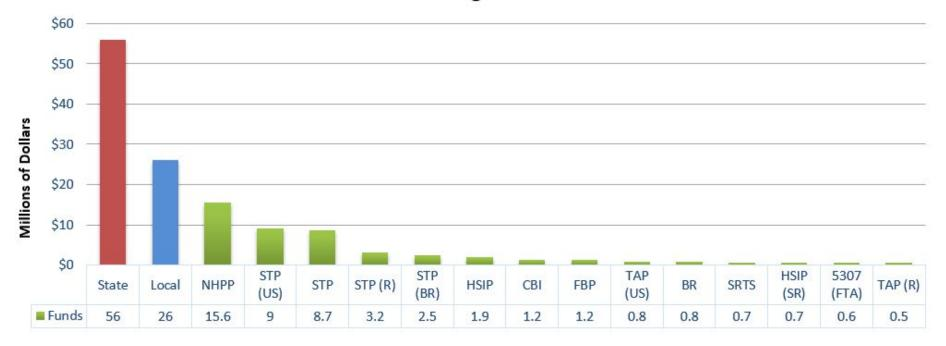
2017 TIP PROJECTS NOT INCLUDED IN THE 2018 TIP

The following MPO projects were included in the <u>funding secured</u> section of the previous WCOG 2017 TIP but are not included in the same section of the 2018 TIP. Projects were removed for various reasons including: underway, completed, cancelled, on hold, rescheduled beyond 2021, purchased (WTA), or not started as of the adoption date of this document but expected to start before 2018 TIP takes effect.

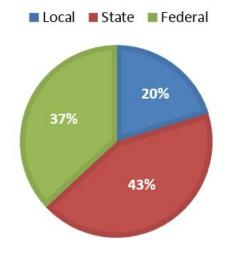
Jurisdiction	Project Name	Description	Total Cost*	Status
Bellingham				
	Granary Ave and Laurel St	Construct Granary Ave and Laurel St	\$10,367	Underway
	West Maplewood Ave Multimodal Improvements	Rechannelization to add bike lanes and sidewalk	3,295	Completed
	Woodstock Intersection Improvements	Widen and revise Woodstock Way and James St	3,300	Underway
Lummi				
	Transit Infrastructure for Bus Shelters Gooseberry Point Pedestrian Project	Reconstruct bus shelters Install pedestrian facilities with sidewalks	110 3,424	Underway Underway
WCOG	Gooseberry Folint Fedesulari Froject	mistali pedestriari lacilities with sidewarks	3,424	Officerway
	IMTC Performance Measures	Develop border related performance	80	Underway
	UPWP - SFYs 2018 & 2019	WCOG Planning and Programming	290	Underway
	Whatcom Smart Trips 2017-2019	Travel demand management program	500	Underway
	International Mobility & Trade Corridor (2017)	Continued binational IMTC program	120	Underway
	Regional Transportation Data Collection and Analysis	Regional transportation data and collection	717	Underway
	Regional Travel Demand Model Update	Update regional travel demand model	295	Underway
Whatcom				
County	Potter Road / South Fork Nooksack River.			
	Bridge No. 148	Remove and replace bridge	9,881	Completed
	I-5/Lake Samish Vic - Stormwater Pipe	Replace stormwater pipes	1,397	Underway
WSDOT	Replacement	Trapico di Communici pipos	.,	,
	I-5/SR 11 Vic to SR 548 Vic - Cable Barrier Upgrade	Replace cable rail systems	2,752	Completed
	SR 20/Rocky Creek to Granite Creek - BST	Bituminous surface treatment	4,619	Completed
	SR 539/Ten Mile Rd Vic to Nooksack Overflow Br - Cable Barrier	Replace cable rail systems	750	Completed
	SR 542/Hedrick Creek - Fish Barrier	Remove and replace for fish-passable	6,224	Underway
	SR 542/Nooksack River to Mt Baker Gate - BST	Bituminous surface treatment	1,480	Completed
		Agreement between WSDOT and WCOG for transportation planning work 17-19 biennium	208	Underway
	I-5/Custer SB SRA - Sewer Line	Sewer line installation	1,447	Underway
WTA	Replacement - NWR			
	Puchase Property		1,300	Underway
	Replace Vanpool Vans	Replace approximately 3 vans	120	Purchased
	Replace Paratransit Mini-buses	Replace approximately 5 mini-buses	580	Purchased
	Replace Full-size Diesel Buses	Replace approximately 7 full-size diesel buses	3,878	Purchased
		Total Projects Cos	t \$57,134	

^{*}Listed in thousands.

MPO Secured Funding Sources 2018 - 2023



MPO Funding by Level of Government



Blank Page

Metroplitan Planning Area Secured Funding Table for 2018-2023 (listed in thousands)

Agency	Project Title	Project Description	Fed Fund Type	Federal Funds	State Funds	Local Funds	Total Funds	Total Project Cost*
Bellingham	Mahogany Ave Arterial	Construct a new multimodal roadway.	STP(US)	1,537	2,250	1,888	5,675	7,388
Bellingham	Orchard Drive Extension beneath Interstate 5	Orchard Drive Extension is a new multi-modal arterial and multi- use trail connection extending from east Birchwood Ave/Squalicum Parkway, under I-5 along the railroad tunnel, to west of James Street.	STP(US)	750	10,000	1,114	11,864	13,409
Bellingham	West Horton Road, Phase I	Construct new minor arterial roadway. Including bike lanes, separated boardwalk path, and illumination.	STP(US)	1,400		2,933	4,333	5,412
Bellingham	Cordata Safe Routes to School Program	The project includes bike lane, sidewalk, planter strip, curb, gutter, boardwalk stream crossing, street lights, education encouragement, walking school bus and enforcement.	SRTS	675		1,045	1,720	1,951
Bellingham	West Horton Road Extension, Phase 2	New road construction extending Horton Rd west as a secondary urban arterial with sidewalks, bike lanes, and turn lanes.	STP(US)	1,000		360	1,360	15,000
Bellingham	Telegraph Road Multimodal Safety Improvements	Reconstruct road to add sidewalks, bike lanes, and center turn lane, curb, gutter, storm water, and pedestrian crossing for transit stop access.	STP(US)	1,650	2,170	1,960	5,780	5,780
Blaine	Boblett St Traffic Channelization and Corridor Improvements	Improvements will include: Channelization, ROW acquisition, non-motorized, sidewalk replacement, storm drainage, roundabout construction.	STP(US)	1,210		239	1,449	1,631
Blaine	Hughes Ave Reconstruction	Widen Hughes Ave and upgrade to truck standards from approx 200 feet west of Peace Portal Dr to approx 200 ft east of I-5 underpass. Other improvements include bus stop, sidewalks, larger turn radii, and storm sewer upgrades.	STP(US)	805	690	150	1,645	2,119
Everson	Lincoln Street Improvements, Phase 1	Reconstruct street to act as a parallel arterial to the State Highway. Adding sidewalks on both sides of the street and a bike lane.	STP(R)	1,171	126	234	1,531	2,104
Everson	Lincoln Street Improvements, Phase II	New construction and extension of Lincoln Street from Washington Street to Blair Drive includes sidewalks and a bike lane.	STP(R)	953	91	196	1,240	1,636
Everson	SR544 S. Everson Sidewalk Improvements	Fill in missing segments of sidewalk along SR 544 from approximately Robinson Street to Everson Road.	TA(Ru)	837	497	785	2,119	2,252
Ferndale	Thornton Street Overpass	Construct elevated crossing over BNSF railway to connect Malloy Ave to Portal Way / Second Ave Roundabout.			1,600		1,600	33,345
Lynden	Jim Kaemingk Sr. Trail Extension	The project includes shared use path, sidewalk, curb, gutter, planter strip, speed feedback signs with flashing beacons, and educational materials and events.	TAP(US)	195	291	208	694	1,099

Metroplitan Planning Area Secured Funding Table for 2018-2023 (listed in thousands)

Agency	Project Title	Project Description	Fed Fund	Federal	State	Local	Total Funds	Total Project
			Туре	Funds	Funds	Funds		Cost*
Lynden	Main Street Corridor Completion	Improve remaining section of Main Street between SR539 and	STP(US)	8		1,802	1,810	2,108
		Berthusen Road to full City all-weather arterial standards.						
Lynden	Riverview Road Gap Elimination	New road construction providing southeastern access to	STP(US)	764	776	810	2,350	3,002
		downtown Lynden and Historic Business District.						
Whatcom	Birch Bay Drive & Pedestrian Facility	This project will construct a soft shore roadway protection berm	TAP (U)	1,610		8,017	9,627	11,450
County		with a pedestrian pathway and install drainage upgrades.						
Whatcom	Lummi Island Dolphin and Breakwater	Replace existing timber pile dolphins and breakwater with steel	FBP	1,211		489	1,700	1,750
County	Replacement	pile supported structures						
Whatcom	West Badger Rd / Bertrand Creek Bridge	Replace existing bridge with new bridge structure	STP(BR)	1,255		334	1,589	1,808
County	No. 50 Replacement Project							
Whatcom	Roberts Road/Anderson Creek Bridge	Replace existing bridge with new bridge structure	STP(BR)	1,246		604	1,850	2,026
County	No. 249 Replacement Project							
Whatcom	Hannegan Rd / Ten Mile Creek Bridge	Replace existing bridge with new bridge structure	STP(R)	850		750	1,600	1,730
County	No. 236 Replacement Project							
Whatcom	E. Smith & Hannegan Road Intersection	Reconstruct intersection to include: left turn lanes, lengthen	STBG(Ru)	1,000		1,400	2,400	2,400
County	Improvements	Hannegan Road channelization, increase turn radii for truck						
		traffic, and stormwater management.						
Whatcom	Marine Drive Reconstruction	Reconstruct to add pedestrian and bicycle facilities	STBG (US) /	1,510		690	2,200	2,200
County			TA (US)					
WSDOT	SR 20/Cascade Rd Vic to Goodell Creek	Install centerline rumblestrips	HSIP	214	5		219	219
	Campground - Rumblestrip							
WSDOT	SR 20/Lillian Creek to Granite Creek -	Install centerline rumblestrips	HSIP	654	16		670	670
	Rumblestrip Installation							
WSDOT	SR 20/Newhalem to Lillian Creek -	Install centerline rumblestrips	HSIP / STP	1,104	27		1,131	1,131
	Rumblestrip Installation							
WSDOT	SR 539/Bay-Lyn Dr to SR 546 - ADA	Improve pedestrian safety by upgrading to ADA complient	NHPP	1,242	29		1,271	1,271
	Compliance	sidewalks						
WSDOT	SR 539/Telegraph Road to Westerly	Improve pedestrian safety by upgrading to ADA complient	NHPP	471	. 11		482	482
	Road - ADA Compliance	sidewalks						
WSDOT	SR 542/Dewey Rd Vic - Culvert	Replace existing culvert with 18" culvert	STP	168	4		172	172
	Replacement							
WSDOT	SR 542/Glacier Creek Bridge CED -	Replace existing bridge with longer structure that includes fish	STP	1,736	128		1,864	34,260
	Replace Bridge	passable stream below bridge.						
WSDOT	SR 542/I-5 to Hannegan Road Vicinity -	Improve pedestrian safety by upgrading ADA sidewalk ramps	STP	715	15		730	880
	ADA Compliance	within the project limits.						
WSDOT	SR 542/SR 9 East Junctiion - Intersection	Install single lane roundabout at the intersection of SR 542 and	СВІ	1,169	24		1,193	1,541
	Improvements	SR 9 East Junction.						

Metroplitan Planning Area Secured Funding Table for 2018-2023 (listed in thousands)

Agency	Project Title	Project Description	Fed Fund Type	Federal Funds	State Funds	Local Funds	Total Funds	Total Project Cost*
WSDOT	SR 548/Kickerville Rd - Intersection Improvements	Install single lane roundabout at the intersection of SR 548 and Kcikerview Rd.	HSIP	835	35		870	870
WSDOT	SR 9/Tawes Creek - Fish Passage	Remove the existing fish passage barrier and replace it with a fish passable structure. Project is funded through WA Connecting Washington Account funds.			1,788		1,788	2,604
WSDOT	SR 9/Two Tributaries to Tawes Creek - Fish Passage	Remove the existing fish passage barrier and replace it with a fish passable structure. Project is funded through WA Connecting Washington Account funds.			2,008		2,008	2,939
WSDOT	Asphalt/Chip Seal Preservation Whatcom Council of Governments	Roadway resurfacing	STP / NHPP	15,987	3,923		19,910	19,110
WSDOT	I-5/Northbound On-Ramp at Bakerview - Improvements	Construct northbound on-ramp on east side of I-5. Project is funded through WA Connecting Washington Account funds.			8,500		8,500	10,000
WSDOT	I-5/Slater Road Interchange - Improvements	Inchange improvements. Project is funded through WA Connecting Washington Account funds.			21,100		21,100	21,100
WSDOT	I-5/Tributary to California Creek - Fish Passage	Remove the existing fish passage barrier and replace it with a fish passable structure.	NHPP	3,253	66		3,319	3,958
WTA	Replace paratransit mini buses	Replacing approximately 6 buses.	5307	638		113	750	750
*Total project o	osts estimates include all phases and both planned and fundi	ng secured.	Totals	49,823	56,170	26,121	132,113	223,557

Funding Secured Non-MPO Projects (listed in thousands)

Agency	Project Title	Project Description	Fed Fund	Federal	State	Local	Total	Total Project			
		Type Funds		Funds Funds		Type Funds Funds Funds		Type Funds Funds Fu		Funds	Cost*
Lummi Nation	Gooseberry Point Pedestrian	Install pedestrian facilities including separated	TTP	500			500	3,424			
	Project	shoulders and sidewalks or raised pathways.									
*Total Project Costs es	stimates all phases and funding planned and secu	ired.	Totals	\$500	\$0	\$0	\$500	\$3,424			

WCOG 2018-2021 TIP Feasibility Table

Anticipated Federal Funding & Programmed Expenditures (in Thousands)

	Funding Type	Year	Starting Balance	Annual Allocation	Total Available	Total Program	Remaining Balance
- 0		2018	\$1,983	\$2,578	\$4,561	\$4,153	\$408
der	STDG (US 0 D)	2019		2,578	2,986	2,504	482
d Fe	STBG (US & R)	2020		2,578	3,060	2,784	276
anage Funds		2021		2,578	2,854	1,815	1,039
lan Fur		2018	634	246	880	284	596
-B	TA (US & R)	2019		246	842	800	42
WCOG-Managed Federal Funds	1A (US & K)	2020		246	288	0	288
		2021		246	534	568	-34
	CBI	2018		1,169	1,169	1,169	0
	FBP	2019		1,211	1,211	1,211	0
	HSIP	2018		1,188	1,188	1,188	0
s		2019		703	703	703	0
State-Managed Federal Funds	NHPP	2018		77	77	77	0
ra		2019		946	946	946	0
ede		2020		4,965	4,965	4,965	0
ed F		2021		5,346	5,346	5,346	0
nag	SRTS	2018		675	675	675	0
Ma		2018		3,286	3,286	3,286	0
ate-	CTD	2019		1,367	1,367	1,367	0
St	STP	2020		58	58	58	0
		2021		2,277	2,277	2,277	0
	070/223	2018		1,246	1,246	1,246	0
	STP(BR)	2019		1,255	1,255	1,255	0
ds ds	5307 (FTA)	2018		638	638	638	0
Fed Funds	TTP	2018		500	500	500	0

Federal Funds \$42,912 \$39,815

State & Local Funds 61,118 61,118

All Funds 104,030 100,933

Blank Page

Unfunded Projects (listed in thousands)

Agency	Project	Туре	Cost Estimate
Bellingham	James Street Multimodal Improvements	Construction	7,000
	North James Street Multimodal Arterial Connection	Construction	3,000
	James / Bakerview Intersection Safety Improvements	Construction	3,805
	Northwest Ave / Bakerview Rd. Intersection Safety Improvements	Construction	4,075
	Horton Rd Extension, Phase 2	Construction Phase	15,000
	Ellis Street Bridge Reconstruction	Reconstruction	3,425
Blaine	I-5 Exit 274 Interchange Environmental Review and Design	Interchange Construction	50,000
	Peace Portal Drive Sidewalk Gap Elimination	Construction	230
	Semiahoo Spit Ped Path Safety Improvements	Construction	2,630
	Marine Dr Phase 3 - LPWRF to Public Pier	Construction	2,700
	Peace Portal/Bell Rd Channelization and Signalization	Intersection Rehabilitation	720
	Various trails citiwide	Construction	2,985
	Mitchell Ave/H St Signalization	Intersection Rehabilitation	540
Everson	BNRR R/W - Trail/Utility Corridor	Right-of-Way	300
Ferndale	Main Street - Barrett Rd to east CL	Reconstruction	3,410
	Thornton Road - Church to Maureen	Construction	775
	Thornton Road - Vista to Malloy	Construction	1,580
	Washington & Vista Intersection Improvements	Construction	1,740
	Main and LaBounty Roundabout	Construction	3,400
	Portal Way Pedestrian and Bike Improvements	Reconstruction	125
	Church and Thornton Road Intersection	Reconstruction	250
Lynden	Bradley Road - Vinup Road to Line Road	Reconstruction	3,450
	Benson Road - Benson Lane to Badger Road	Reconstruction	4,350
	Line Road - Bradley Road to Badger Road	Reconstruction	2,850
	Glenning Street Sidewalk/Trail	Construction	115
	SR-546 Intersection with city arterials	Intersection Rehabilitation	500

Unfunded Projects (listed in thousands)

Agoncy	Project	Typo	Cost	
Agency	Project	Туре	Estimate	
Nooksack Tribe	Mission Road Pedestrian Project	Construction	764	
Sumas	Sumas Ave - Front Street to Garfield Street	Construction	2,150	
WCOG	Unified Planning Work Program		310	
Whatcom County	East Smith Road - Everson Goshen to Mt. Baker Highway	Pavement Rehabilitation	1,450	
	Jackson Road / Terrell Creek Bridge No. 81	Replacement	650	
	Marine Drive / Little Squalicum Bridge No. 1	Rehabilitation	250	
	Slater Road & Northwest Drive	Intersection Rehabilitation	250	
	Slater Road, Interchange to Pac Hwy	Reconstruction	16,000	
	Slater Road, Northwest Drive to Aldrich	New Roadway	20,000	
	Slater Road and Haxton Way Intersection	Intersection Rehabilitation	250	
	Smith Rd & Northwest Drive	Intersection Rehabilitation	250	
	Lincoln Rd - II, Harborview Rd to SR 548	Reconstruction	5,000	
	Marine Drive II, Alderwood Ave to Bridge No 172	Reconstruction	5,000	
	Mt Baker Chamber Welcome Center Project	Construction	1,500	
	Kendall Trail	Pathway Construction	6,500	
WTA	BELLINGHAM TRANSIT STATION CONSTRUCTION	Construction	1,425	
	REPLACE PARATRANSIT MINI BUSES		4,504	
	REPLACE FULL-SIZE DIESEL BUSES		27,569	
	REPLACE VANPOOL VANS		607	
	ELECTRIC BUS LEASE AND INFRASTRUCTURE INSTALLATION		1,380	

TOTAL \$117,274